



# FISHING IN BOWLAND

### A diverse range of fishing localities in and around the Forest of Bowland AONB



The Forest of Bowland Area of Outstanding Natural Beauty (AONB) is a nationally protected landscape and is internationally important for its heather moorland, blanket bog and rare birds. The AONB is managed by a partnership of landowners, farmers, voluntary organisations, wildlife groups, recreation groups, local councils and government agencies, who work to protect, conserve and enhance the natural and cultural heritage of this special area. Visit www.forestofbowland.com for more information. This leaflet provides details and a location map of places to fish in and around the Forest of Bowland AONB. The Forest of Bowland is blessed with four of the most scenic and unspoiled rivers in the country, the Ribble, Hodder, Wyre and Lune. All are mainly game fish orientated with salmon, sea trout and brown trout being the staple but with a growing popularity for grayling fishing, particularly on the upper Hodder.


For the still water angler Stocks Reservoir is the largest and perhaps the most dramatic of locations being at the headwaters of the Hodder. Rainbows, blues, browns and the occasional wild brownie are on offer, but the smaller venues should not be ignored as they all have their own character and many also offer accommodation. With such a diverse range of fishing and accommodation available, why not turn your fishing trip in to a holiday.

A directory of other places to fish in the area is also available on the Environment Agency Website at www.environment-agency.gov.uk

Some of the fishing venues can offer access for all in the form of a Tramper – an all-terrain electric wheelchair facility for access to bank side angling. This might be useful for those who may have difficulty negotiating uneven footpaths. Please ask about this when making enquiries



# The Lune Rivers Trust






The Lune Habitat Group started in 1998, and in 2008 became the Lune

Rivers Trust. We are an environmental group of volunteers dedicated to the protection and improvement of the Lune Catchment. Over the past 13 years we have carried out over 80 miles of habitat improvements which help fish stocks by reducing pollution and by increasing available food and shelter. We have removed or eased manmade impediments to fish migration such as weirs, fords or pipe bridges and we have many more projects in hand for the coming year.

For more information visit www.luneriverstrust.org.uk or phone Sarah Littlefield, the Trust Secretary on 015242 22174

# The Ribble Rivers Trust





The Ribble Rivers Trust is a local environment habitat group set up to help the rivers and streams of

the Ribble Catchment to recover their former condition and provide self sustaining fish stocks once more. The Ribble Catchment covers more than half of the AONB. Along with carrying out a series of projects to improve rivers and brooks for fish life, Ribble Rivers Trust also run an Angling Passport Scheme which opens up new waters bringing the joy of river fishing to more people. The scheme uses token payments and so is ideal for day visitors looking for somewhere new to fish. For further information visit www.ribbletrust.org.uk/passport/ribble/

For more information visit **www.ribbletrust.org.uk** or phone **01200 444452.** 

### Listings Key



Green Tourism Business Scheme Award

**WHQA** Taste Lancashire Highest Quality Assured Award



Pavid Bellamy Gold Award

- 💪 National Accessible Scheme Mobility I
- ▲ ►► AA Pennant Rating

🛞 AA Rosette

### Bank House Fly Fishery



2<sup>1</sup>/<sub>2</sub> acre water designed with fly-fishing and wildlife in mind. 12 small islands are scattered over the water

giving the fishery a network of swims and pools; rich in both aquatic and terrestrial insect life. Fishing lodge with tackle hire and tuition available and with big rainbow, blue, brown and tiger trouts on the prowl you never know what you might catch.

Low Mill, Caton, Nr Lancaster LA2 9HX web: www.stocksreservoir.com tel: 01524 770412

### 2 Barnsfold Water



Barnsfold Water Trout Fishery is situated in the shadow of Beacon Fell Country Park and is approximately 6 miles from junction 32 on the M6. Two lakes – Barns and Beacon – each about 11 acres, offer excellent bank fishing. Facilities include boat hire, toilets, tackle shop and hire. Casting tuition is available.

Barns Lane, Goosnargh PR3 2NJ tel: 01995 61583 web: www.barnsfoldwaters.co.uk email: jfcasson@hotmail.com





The lake at Cleveley Mere is a totally unique lakeside boutique lodge holiday destination. Set in our very own 24 acre lake in our 34 acre nature reserve. Day tickets available, or why not extend your visit and stay in either a self catering lodge, tree house or Huf Haus - available for short and longer breaks.

Gold \_ @ ★★★★ <u>&</u> \_ @ @HQA

Cleveley Bank Lane, Scorton PR3 IBY tel: 01524 793644 web: www.cleveleymere.com email: enquiries@cleveleymere.com

### Dales Anglers



Angling supplies for fly fishing and coarse, including weights, hooks, nets, lines, reels and general accessories. Mepps, flying C's and flies made in-shop to your specifications. Weekly permits are available for the River Wenning. Helpful staff with local knowledge. Call in at the back of Slipped Disc record shop to see us!

I Grove Cottage, 44A Main Street, Bentham LA2 7HN tel: 01524 261612

### Slaidburn (King – Wilkinson) Estate



Forrest Hills offers both lake and river fly fishing in a beautiful and peaceful location with excellent access. Beginners fly-fishing tuition available, which can also be incorporated into corporate training and teambuilding days. Also, visit the recently opened low carbon resource centre including a café to sample some delicious homemade, local produce.

Hazelrigg Lane, Ellel, Lancaster LA2 0PL tel: 01524 752566 or 07941 473469 web: www.forresthills.co.uk email: colin@forresthills.co.uk


### 🚱 Inn at Whitewell



The Inn at Whitewell sits high on the banks of the River Hodder, a beautiful 17th century coaching Inn with 23 bedrooms (plenty with four posters) and wonderful peat fires. Recognised by the AA as a 5-star Inn and by the Good food Guide for its excellent foods. Guests can fish the five miles of the Hodder for trout, sea trout and salmon.



Whitewell, Near Clitheroe BB7 3AT tel: 01200 448222 web: www.innatwhitewell.com email: reception@innatwhitewell.com



Fishing is available on a 21/2 mile stretch on the River Hodder at Slaidburn on specified banks between Hammerton Hall and Great Dunnow. Full details are available at the Central Stores in Slaidburn – opening times Mon-Fri 8.00 to 17.30, Sat 8.30 to 17.00, Sun 9.00 to 12.00. Daily, weekly or seasonal tickets.

Central Stores and Post Office, Slaidburn BB7 3ER tel: 01200 446268

# 8 Red Pump Inn

This traditional country Inn in the Bowland countryside offers excellent local produce in the restaurant, superb ales in the bar; three beautifully appointed 4-star guest rooms and exclusive fishing on the River Hodder (grayling, trout and salmon) for residents.

★★★★ Silver WHQA

Clitheroe Road, Bashall Eaves BB7 3DA web: www.theredpumpinn.co.uk tel: 01254 826227

### 9 Riverside Caravan Park



Riverside Caravan Park is a secluded park on the banks of the River Wenning, set in a delightful part of the

countryside. Daily, weekly and seasonal permits for the private stretch on the River Weening are available from reception. We also have two self-catering holiday cottages.

High Bentham, Lancaster LA2 7FJ tel: 01524 261272 or 07711 587 428 web: www.riversidecaravanpark.co.uk email: info@riversidecaravanpark.co.uk

### 10 Stocks Reservoir



and lying within the AONB, Stocks has a wild, unspoiled quality. 25 boats fitted with petrol outboards. Tuition and guiding available. Lodge open from 8am until dusk, with a member of the team on duty to offer help and advice. Well-stocked tackle shop and café.

The largest fly fishery in the North West

Catlow Road, Slaidburn BB7 3AQ web: www.stocksreservoir.com tel: 01200 446602

### Wyresdale Park



There are four beautiful wooden 'clinker' rowing boats, several jetties dotted and plenty of brown trout, rainbow trout and carp. The water is 17 acres in total and very peaceful. Fishing is charged by the day and arranged at the Hall, there is also the Apple Store cafe which is open Wednesday to Sunday for delicious homemade food and drink.

Snowhill Lane, Scorton PR3 IBA web: www.wyresdalepark.co.uk tel: 01524 791874

### 12 Wyreside Lakes



A beautiful award-winning haven of fishing lakes and nature trails covering 120 acres. A mixture of carp, pike and coarse fishing, offering a variety of species and size – a challenge to both the professional and novice angler. All combined with a 4-star rated caravan and camping site makes it a number one fishing and holiday venue.

Sunnyside Farmhouse, Bay Horse, Lancaster LA2 9DG tel: 01524 792093 web: www.wyresidelakes.co.uk email: wyresidelakes@btconnect.com

For full information about facilities view an Interactive Map of the Forest of Bowland AONB at www.forestofbowland.com/interactivemap

### Map Key

- Fishing Locations
- Tea Shops
- Information Centres
- P Parking
- Historical Interest Sites
- Viewpoints
- Petrol Stations
- Walking Route Start Points
- Cycling Route Start Points
- Elevation Height Above Sea Level
- •натала Station

### Fishing Locations

- Bank House Fly Fishery
- Bank House Fly Fishery

Riverside

📧 Red Pump Inn

Caravan Park

**10** Stocks Reservoir

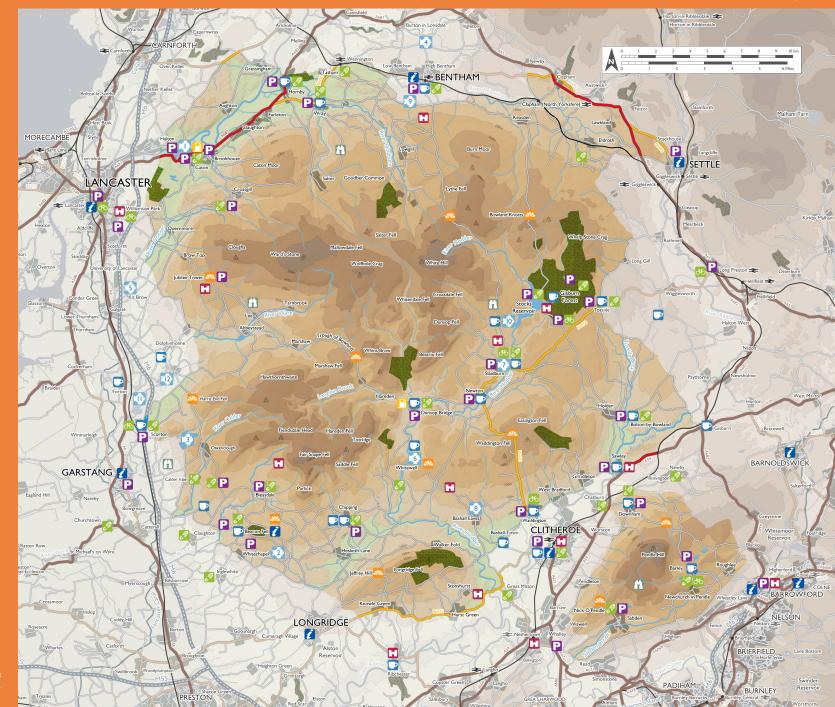
Wyresdale Park

Wyreside Lakes

- 2 Barnsfold Water
- Cleveley Mere Lakeside Lodges
- 🛃 Dales Anglers
- Slaidburn (King Wilkinson) Estate
- 🙆 Inn at Whitewell



Map Produced by Countryscape. Contains Ordnance Survey data © Crown copyright and database right 2012.



For more information about the Forest of Bowland AONB

visit www.forestofbowland.com or stay in touch via twitter.com/forestofbowland

Forest of Bowland AONB, The Stables, 4 Root Hill Estate Yard, Whitewell Road, Dunsop Bridge, Lancashire, BB7 3AY

### Tel: 01200 448000 email: Bowland@lancashire.gov.uk

All those enjoying the Forest of Bowland AONB are asked to follow the Countryside Code at **www.countrysideaccess.gov.uk** and adhere to signs, particularly at sensitive times such as the lambing and birding nesting seasons during spring and summer.

For other information about places to visit and things to see and do in the area,

contact Visitor Information Centres:

Bowland Visitor Centre – Beacon Fell Country Park, 01995 640557

Barnoldswick – Fernlea Avenue, 01282 666704

Bentham – Town Hall, Station Road, 01524 262549

Clitheroe – Platform Gallery & Visitor Information Centre, Station Rd, 01200 425566

Colne – Boundary Mill Stores, 01282 856186

Garstang – Cherestanc Square, Off Park Hill Road, 01995 602125

Lancaster – The Storey, Meeting House Lane, 01524 582394

Pendle Heritage Centre – Park Hill, Barrowford, 01282 661701

Preston – The Guild Hall, 01772 253731

**Settle** – Town Hall, 07129 825192

### Also visit:

Marketing Lancashire www.visitlancashire.com

### Welcome to Yorkshire www.yorkshire.com

Front cover photograph - © Barrie Tyrer www.ribblesdale.net. Other photographs: © Graham Cooper, www.forestofbowlandimages.com, © Charlie Hedley/Natural England, and those supplied by businesses included in this leaflet.

Lancashire County Council acts as the lead authority for the Forest of Bowland AONB Advisory Committee a partnership comprising: Lancashire County Council, North Yorkshire County Council, Craven District Council, Lancaster City Council, Pendle Borough Council, Preston City Council, Ribble Valley Borough Council, Wyre Borough Council, Lancashire Association of Parish and Town Councils, Yorkshire Local Councils Association, NWDA, DEFRA, Natural England, United Utilities plc, Environment Agency, Royal Society for the Protection of Birds (RSPB), Forest of Bowland Landowning and Farmers Advisory Group and the Ramblers Association.

Ordnance Survey Map Explorer OL41, Forest of Bowland & Ribblesdale covers this area as well as a Harvey Map: Forest of Bowland for walkers, cyclists and horserider.

Leaflet available in large text format on request.

## www.forestofbowland.com